

Overview of Preliminary Chapter 2 & 3 Content May 24, 2023

#### **Today's Meeting**

- Project Overview and Status Update
- Preliminary Chapter 2 Zoning Districts
  - Chapter Structure and Content Overview
  - Discussion Questions
- Preliminary Chapter 3 Use Regulations
  - Chapter Structure and Content Overview
  - Discussion Questions
- Next Steps





#### PROJECT OVERVIEW

#### **UDO Update Process**

- Step 1: Project Kick Off
- **Step 2**: Begin Public Engagement
- **Step 3**: Existing UDO Analysis and Preliminary Recommendations
- Step 4: Draft UDO Sections and Review Meetings
- Step 5: Manual of Specifications, Standards, and Design (MSSD) Comprehensive Update and Reorganization
- Step 6: Draft and Final UDO and MSSD
- Step 7: UDO Adoption





# CHAPTER 2: ZONING DISTRICTS

#### **Goal of Meeting**

- Provide a high-level overview of PRELIMINARY
  - Chapter 2: District Standards
  - Chapter 3: Use Regulations

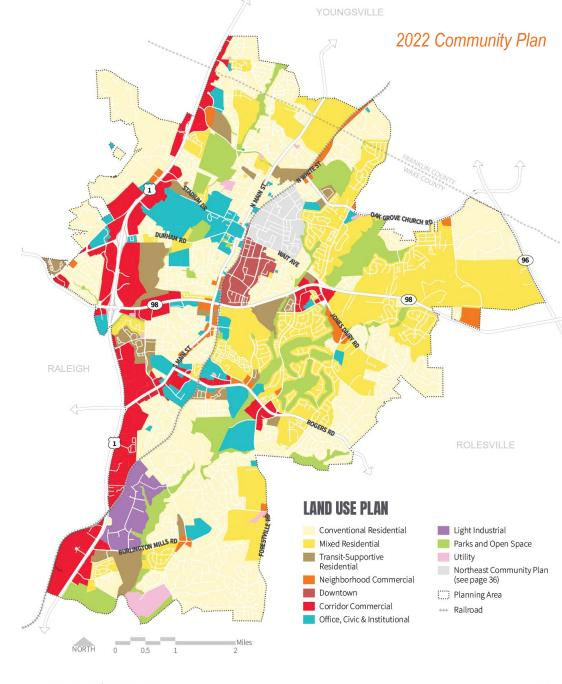
#### Discuss

- Whether the proposed regulations are appropriate for Wake Forest
- How the proposed regulations should be refined to better reflect the vision of the community and modern best practices



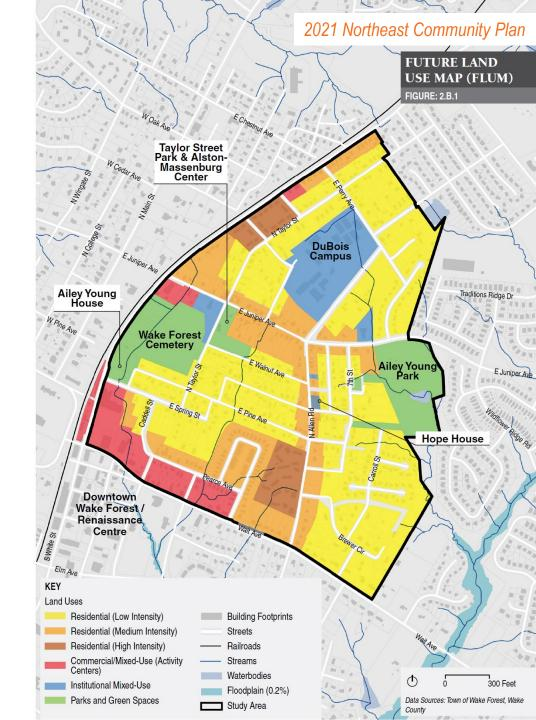
# Why update zoning districts?

- Align with:
  - Land Use Plan in 2022 Community Plan
  - Future Land Use Map in 2021 Northeast Community Plan
- Streamline the UDO and Zoning Map
- Minimize nonconformities



# Why update zoning districts?

- Align with:
  - Land Use Plan in 2022 Community Plan
  - Future Land Use Map in 2021 Northeast Community Plan
- Streamline the UDO and Zoning Map
- Minimize nonconformities



# Future Land Use Designation & Proposed Base District Crosswalk

Future Land Use Designation	Corresponding Proposed Zoning District
Northeast Community (Low Intensity Residential)	Northeast Community Residential – NCR
Conventional Residential	General Residential – GR
Mixed Residential	Mixed Use Residential – MUR
Transit Supportive Residential	Transit Supportive Residential – TSR
Neighborhood Commercial	Neighborhood Business – NB
Downtown	Downtown Core – DC
Corridor Commercial	Corridor Business – CB
Light Industrial	Industrial – IND
Office, Civic, and Institutional	Civic and Institutional – CI
Parks and Open Space	Parks and Open Space – OS

# **Current Zoning District & Proposed Base District Crosswalk**

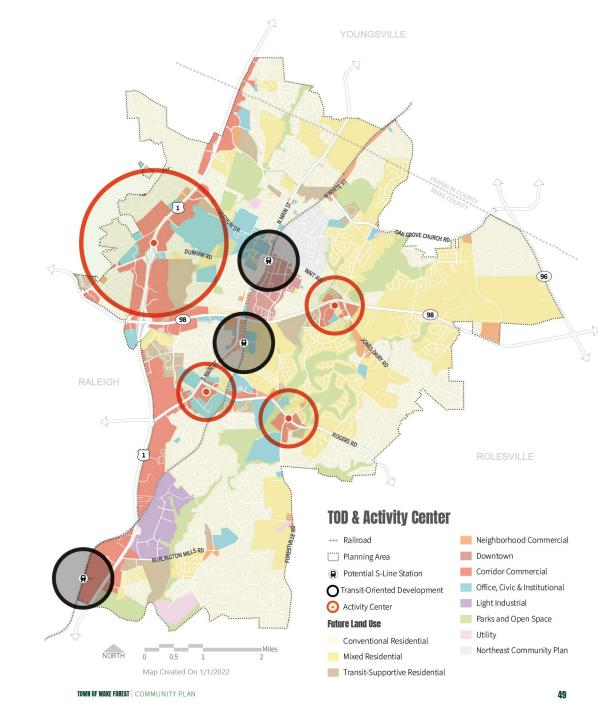
Current Zoning District	Corresponding Proposed Zoning District
General Residential – GR3, GR5 Urban Residential – UR	Northeast Community Residential – NCR
General Residential – GR3, GR5, GR10	General Residential – GR
General Residential – GR5, GR10 Urban Residential – UR Residential Mixed Use – RMX Neighborhood Mixed Use - NMX	Mixed Use Residential – MUR
General Residential – GR5, GR10 Residential Mixed Use – RMX Urban Residential – UR	Transit Supportive Residential – TSR

# **Current Zoning District & Proposed Base District Crosswalk**

Current Zoning District	Corresponding Proposed Zoning District
Neighborhood Business – NB	Neighborhood Business – NB
Renaissance Area Historic Core – RA-HC Urban Mixed Use – UMX	Downtown Core – DC
Highway Business – HB	Corridor Business – CB
Light Industrial – LI Heavy Industrial – HI	Industrial – IND
Institutional Campus District – ICD	Civic and Institutional – CI
Open Space – OS	Parks and Open Space – OS

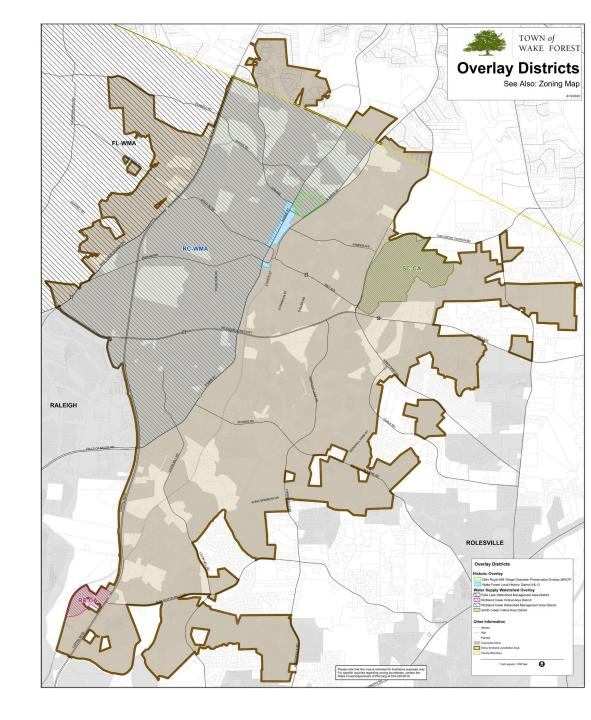
## Proposed Overlay Districts

- Transit Oriented Development Overlay TOD-O
- Activity Center Overlay AC-O
- Local Historic Overlay LH-O
- Mill Village Character Overlay MV-O
- Watershed Protection Overlay WP-O



# Proposed Overlay Districts

- Transit Oriented Development Overlay TOD-O
- Activity Center Overlay AC-O
- Local Historic Overlay LH-O
- Mill Village Character Overlay MV-O
- Watershed Protection Overlay WP-O



#### **Chapter 2: Zoning Districts Chapter Purpose and Structure**

#### Purpose

- Establish zoning district purpose, dimensional standards, and allowed encroachments
- Allow for orderly development
- Maintain Wake Forest's historic character
- Protect natural resources

#### Structure

- 1. General Provisions
- 2. Establishment of Zoning Districts
- 3. Base Zoning Districts
- 4. Planned Unit Development Zoning Districts
- 5. Overlay Zoning Districts
- Allowable Encroachments into Required Setbacks

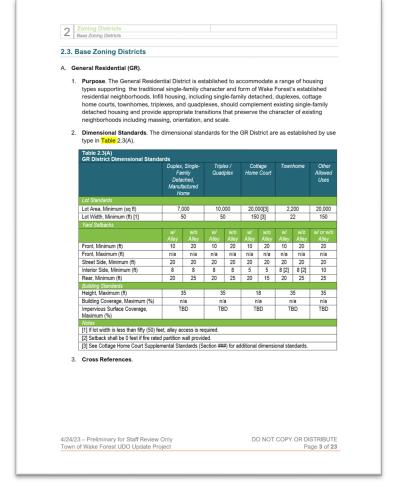
#### Chapter 2: Zoning Districts Establishment of Districts

- Base Districts
- Conditional Districts
  - Allows for proposal of more restrictive standards than base district
- Planned Unit Development Districts
  - Allows Town to approve flexibility from base district standards if certain criteria are met
  - Criteria to be established later in the UDO Update process
- Overlay Districts



### Chapter 2: Zoning Districts Base and Overlay Zoning Districts

- District one-pager to improve user-friendliness
- Purpose Statement
- Dimensional Standards include
  - Lot standards
  - Yard setbacks
  - Building standards
- Dimensional Standards established per district
  - By use
  - By subdistrict



#### Chapter 2: Zoning Districts What is a subdistrict?

- Established for
  - Downtown Core DC
  - Transit Oriented Development Overlay TOD-O
  - Watershed Protection Overlay WP-O
- Recognize and regulate unique character of different areas within a district



# Chapter 2: Zoning Districts General Residential (GR)

Purpose. The General Residential District is established to accommodate a range of housing types supporting the traditional single-family character and form of Wake Forest's established residential neighborhoods. Infill housing, including single-family detached, duplexes, cottage home courts, townhomes, triplexes, and quadplexes, should complement existing single-family detached housing and provide appropriate transitions that preserve the character of existing neighborhoods including massing, orientation, and scale.

Table 2.3(A) GR District Dimensional Standards									
GR District Dimensional Standa	Duplex, Single- Family Detached, Manufactured Home		Tripl Quad		Cottage Home Court		Townhome		Other Allowed Uses
Lot Standards									
Lot Area, Minimum (sq ft)	7,0	000	10,0	000	20,0	00[3]	2,2	.00	20,000
Lot Width, Minimum (ft) [1]	5	0	50	)	150	[3]	2	2	150
Yard Setbacks									
	w/ Alley	w/o Alley	w/ Alley	w/o Alley	w/ Alley	w/o Alley	w/ Alley	w/o Alley	w/ or w/o Alley
Front, Minimum (ft)	10	20	10	20	10	20	10	20	20
Front, Maximum (ft)	n/a	n/a	n/a	n/a	n/a	n/a	n/a	n/a	n/a
Street Side, Minimum (ft)	20	20	20	20	20	20	20	20	20
Interior Side, Minimum (ft)	8	8	8	8	5	5	8 [2]	8 [2]	10
Rear, Minimum (ft)	20	25	20	25	20	15	20	25	25
Building Standards									
Height, Maximum (ft)	3	5	35 18 35			5	35		
Building Coverage, Maximum (%)	n,	/a	n/a n/a		n/	'a	n/a		
Impervious Surface Coverage, Maximum (%)	TE	3D	D TBD TBD		TBD		TBD		
Notes									
[1] If lot width is less than fifty (50) feet, alley access is required.									
[2] Setback shall be 0 feet if fire rated partition wall provided.									
[3] See Cottage Home Court Supplemental Standards (Section ###) for additional dimensional standards.									

### Chapter 2: Zoning Districts Northeast Community Residential (NCR)

Purpose. The Northeast Community Residential District is established to preserve and protect the special character of the Northeast Neighborhood as identified in the Northeast Community Plan. Defining characteristics of the district include single-story, detached homes with front porches and without street facing attached garages.

Table 2.3(B) NCR District Dimensional Standards				
	Duplex, Single- Family Detached	Other Allowed Uses		
Lot Standards				
Lot Area, Minimum (sq ft)	5,000	10,000		
Lot Width, Minimum (ft)	50	100		
Yard Setbacks				
Front, Minimum (ft)	[1]	20		
Front, Maximum (ft)	n/a	n/a		
Street Side, Minimum (ft)	20	20		
Interior Side, Minimum (ft)	8	10		
Rear, Minimum (ft)	25	25		
Building Standards				
Height, Maximum (ft)	24	24		
Building Coverage, Maximum – Parcels 10,000 sq ft or less in area (%)	45	n/a		
Building Coverage, Maximum – Parcels more than 10,000 sq ft in area (%)	25	n/a		
Impervious Surface Coverage, Maximum (%)	TBD	TBD		
Notes				

[1] The principal building setback shall be no more or no less than five feet from the average established front yard of developed lots within 300' on each side of such lot, fronting on the same street as such lot, and within the NCR district.

#### **Chapter 2: Zoning Districts** Mixed Use Residential (MUR)

**Purpose.** The Mixed Use Residential District is established to incorporate a broad mix of housing types integrated within neighborhoods. Development in this district is more compact and creates highly walkable neighborhoods. This district also offers limited commercial uses in pedestrian-scaled structures that should be safely and conveniently accessible to nearby residents through the pedestrian and bicycle transportation network. The district should serve as a transition between residential districts and nonresidential districts.

Table 2.3(C) MUR District Dimensional Stand	dards								
	Duplex,	Single- mily	Tripl Quad			tage Court	Town	home	Other Allowed Uses
Lot Standards									
Lot Area, Minimum (sq ft)	n	/a	7,0	00	20,00	00 [3]	n,	′a	10,000
Lot Width, Minimum (ft) [1]	3	0	50	)	150	[3]	2	0	100
Yard Setbacks									
	w/ Alley	w/o Alley	w/ Alley	w/o Alley	w/ Alley	w/o Alley	w/ Alley	w/o Alley	w/ or w/o Alley
Front, Minimum (ft)	n/a	n/a	n/a	n/a	n/a	n/a	n/a	n/a	n/a
Front, Maximum (ft)	20	20	20	20	20	20	20	20	20
Street Side, Minimum (ft)	5	10	10	10	10	10	10	10	10
Interior Side, Minimum (ft)	5	5	5	5	5	5	5 [2]	5 [2]	5 [2]
Rear, Minimum (ft)	20	15	20	15	20	15	20	15	15
Building Standards									
Height, Maximum (ft)	3	5	3	5	24		35		50
Height, Minimum (stories)	n	n/a			n/a		2		n/a
Frontage Build Out, Minimum (%)	n	n/a		а	n/a		n/a		60
Building Coverage, Maximum (%)	n/a		n/	а	n/a		n/a		n/a
Impervious Surface Coverage, Maximum (%)	TBD		TB	D	TBD		TBD		TBD
Notes									
[1] If lot width is less than fifty (50) feet, alley access is required.									

- [2] Setback shall be 0 feet if fire rated partition wall provided
- [3] See Cottage Home Court Supplemental Standards (Section ###) for additional dimensional standards.

### Chapter 2: Zoning Districts Transit Supportive Residential (TSR)

**Purpose.** The Transit Supportive Residential District is established to accommodate higher intensity residential uses in active, pedestrian friendly environments with proximity to public transportation. Development may include residential and non-residential uses within a single building or development for convenient residential access to amenities, such as commercial, office, and civic uses. Retail and professional office uses should front primary roadways and residential uses should primarily be located in rear or upper stories. Parking should be located in the rear of buildings to create activated street frontages with enhanced walkability.

	Two Over Two	Townhome		Other Allowed Uses		
Lot Standards						
Lot Area, Minimum (sq ft)	n/a	n	/a	n/a		
Lot Width, Minimum (ft) [1]	70	1	8	100		
Yard Setbacks						
	w/ or w/o Alley	w/ Alley	w/o Alley	w/ or w/o Alley		
Front, Minimum (ft)	n/a	n/a	n/a	n/a		
Front, Maximum (ft)	18	10	18	18		
Street Side, Minimum (ft)	n/a	n/a	n/a	n/a		
Street Side, Maximum (ft)	18	10	18	18		
Interior Side, Minimum (ft)	5	5 [2]	5 [2]	5		
Rear, Minimum (ft)	5	20 5		5		
Building Standards						
Height, Maximum (ft)	50	50 35 75 [3]				
Height, Minimum (stories)	2		2	2		
Frontage Build Out, Minimum (%)	60	n/a 60				
Building Coverage, Maximum (%)	n/a	n	n/a			
Impervious Surface Coverage, Maximum (%)	TBD	TBD TBD		TBD		
Notes						

[3] Buildings greater than four stories in height shall be subject to the Height Transition standards

established in Section ###.

## Chapter 2: Zoning Districts Downtown Core (DC)

Purpose. The Downtown Core District is established to accommodate the sensitive continuation of historic White Street and intensification of development in the surrounding area. Recognizing the varying character of the Downtown, subdistricts are established to accomplish specific objectives, such as historic preservation and residential transitions with the overall goal to further enhance walkability and streetscape vibrancy and to offer Downtown living choices that support area businesses.

Table 2.3(E)				
DC District Dimensional Stand	dards Historic White Street	Core Mixed Use	Creative Corridor	
Lot Standards				
Lot Area, Minimum (sq ft)	n/a	n/a	n/a	
Lot Width, Minimum (ft)	25	25	25	
Yard Setbacks				
Front, Minimum (ft)	n/a	n/a	n/a	
Front, Maximum (ft)	0	0	5	
Street Side, Minimum (ft)	n/a	n/a	n/a	
Street Side, Maximum (ft)	5	5	10	
Interior Side, Minimum (ft)	n/a	n/a	n/a	
Rear, Minimum (ft)	0	0	0	
Building Standards				
Height, Maximum (ft)	35	75 [1] [2]	50 [1]	
Height, Minimum (stories)	n/a	2	2	
Frontage Build Out, Minimum (%)	100	100	80	
Building Coverage, Maximum (%)	n/a	n/a	n/a	
Impervious Surface Coverage, Maximum (%)				

#### Notes

<sup>[1]</sup> Buildings greater than four stories in height shall be subject to the Height Transition standards established in Section ###.

<sup>[2]</sup> All buildings adjacent to a property in the Historic White Street Subdistrict shall be subject to the Height Transition standards established in Section ###.

# Chapter 2: Zoning Districts Neighborhood Business (NB)

Purpose. The Neighborhood Business District is established to accommodate small and moderate scale, local serving nonresidential nodes that provide surrounding residents with convenient access to day-to-day goods and services. Development in this district should be compact, pedestrian oriented, provide multimodal connectivity to surrounding development, and include vertical mixed use buildings with ground floor nonresidential uses and upper floor residential and office uses.

Table 2.3(F) NB District Dimensional Standards			
Lot Standards			
Lot Area, Minimum (sq ft)	7,000		
Lot Width, Minimum (ft)	50		
Yard Setbacks			
Front, Minimum (ft)	n/a		
Front, Maximum (ft)	20		
Street Side, Minimum (ft)	n/a		
Street Side, Maximum (ft)	20		
Interior Side, Minimum (ft)	15		
Rear, Minimum (ft)	20		
Building Standards			
Height, Maximum (ft)	35		
Height, Minimum (stories)	n/a		
Building Footprint, Maximum (sq ft)	25,000		

### Chapter 2: Zoning Districts Corridor Business (CB)

Purpose. The Corridor Business District is established to accommodate larger scale non-residential uses that serve Wake Forest residents as well as the surrounding region. This district should be located at highly visible and accessible locations along major roadways to facilitate convenient access and minimize traffic congestion while supporting multimodal transportation options through internal and external site connections.

T.11. 0.0(0)			
Table 2.3(G) CB District Dimensional Standards			
	iai u 3		
Lot Standards			
Lot Area, Minimum (sq ft)	20,000		
Lot Width, Minimum (ft)	150		
Yard Setbacks			
Front, Minimum (ft)	30		
Front, Maximum (ft)	n/a		
Street Side, Minimum (ft)	30		
Street Side, Maximum (ft)	n/a		
Interior Side, Minimum (ft)	10		
Rear, Minimum (ft)	30		
Building Standards			
Height, Maximum (ft)	75		
Height, Minimum (stories)	n/a		
Frontage Build Out, Minimum (%)	50		

## Chapter 2: Zoning Districts Civic and Institutional (CI)

Purpose. The Civic and Institutional District is established to accommodate larger scale public or semi-public uses, municipal facilities, educational facilities, utilities, and noncommercial places of assembly. This district should be located near residential uses to serve the community while also ensuring sufficient vehicular and pedestrian access is provided.

Table 2.3(H) CI District Dimensional Standards			
Lot Standards			
Lot Area, Minimum (sq ft)	40,000		
Lot Width, Minimum (ft)	100		
Yard Setbacks			
Front, Minimum (ft)	20		
Front, Maximum (ft)	n/a		
Street Side, Minimum (ft)	20		
Street Side, Maximum (ft)	n/a		
Interior Side, Minimum (ft)	15		
Rear, Minimum (ft)	20		
Building Standards			
Height, Maximum (ft)	35		
Height, Minimum (stories)	n/a		
Building Floor Area, Maximum (sq ft)	n/a		

#### Chapter 2: Zoning Districts Industrial (IND)

Purpose. The Industrial District is established to accommodate facilities involved in the manufacturing, processing, storage, and distribution of goods and materials; telecommunication facilities; research centers; life sciences facilities; and flex spaces that support employment opportunities.

Development in the IND district should feature large-scale, typically single story buildings that produce minimal outdoor activity and are concentrated in campus-style industrial parks located near major roadways.

Table 2.3(I) IND District Dimensional Standards			
Lot Standards			
Lot Area, Minimum (sq ft)	40,000		
Lot Width, Minimum (ft)	100		
Yard Setbacks			
Front, Minimum (ft)	30		
Front, Maximum (ft)	n/a		
Street Side, Minimum (ft)	30		
Street Side, Maximum (ft)	n/a		
Interior Side, Minimum (ft)	15		
Rear, Minimum (ft)	20		
Building Standards			
Height, Maximum (ft)	50		
Height, Minimum (stories)	n/a		
Building Floor Area, Maximum (sq ft)	n/a		

### Chapter 2: Zoning Districts Parks and Open Space (OS)

Purpose. The Open Space District is established to preserve and protect environmentally sensitive lands (e.g. floodways, wetlands) and properties that are already under public ownership and/or otherwise restricted for use for passive or active recreation.

Table 2.3(J) OS District Dimensional Standards								
Lot Standards								
Lot Area, Minimum (sq ft)	n/a							
Lot Width, Minimum (ft)	n/a							
Yard Setbacks								
Front, Minimum (ft)	20							
Front, Maximum (ft)	n/a							
Street Side, Minimum (ft)	20							
Street Side, Maximum (ft)	n/a							
Interior Side, Minimum (ft)	10							
Rear, Minimum (ft)	25							
Building Standards								
Height, Maximum (ft)	35							
Height, Minimum (stories)	n/a							
Building Floor Area, Maximum (sq ft)	n/a							

## Chapter 2: Zoning Districts Mill Village Overlay (MV-O)

Purpose. The Mill Village Overlay District is established to preserve and protect the historic and unique characteristics of the buildings, structures, and neighborhood contained within the Glen Royall Mill Village National Register Historic District. This includes promoting traditional development patterns and continuity of the streetscape to reduce conflict between new construction and existing development. The overlay district seeks to protect the charm of this neighborhood originally constructed as housing for mill workers.

Toble 2 5/D\/2\						
Table 2.5(B)(3) MV-O District Dimensional Sta	ndordo					
WV-O DISTRICT DIFFERSIONAL STA						
	Residential	Non-Residential				
Lot Standards						
Lot Area, Minimum (sq ft)	6	5,500				
Lot Area, Maximum (sq ft)	20,000	87,120				
Yard Setbacks						
Front, Minimum (ft)		(1)				
Front, Maximum (ft)		(1)				
Building Standards						
Height, Maximum (ft)	18 (2)					
Building Coverage, Maximum (%)		25				
Notes						

#### Notes

- (1) Principal building setback shall be no more or no less than five feet from the average established front yard of developed lots within 300 feet on each side of such lot, fronting on the same street as such lot, and within the MV-O.
- (2) Building height shall not exceed the greater of one story or the average height of the principal buildings of the same use on lots within 300 feet on each side of such lot, fronting on the same street as such lot, and within the MV-O.

#### **Chapter 2: Zoning Districts Transit Oriented Development Overlay (TOD-O)**

**Purpose.** The Transit Oriented Development Overlay District is established to accommodate higher density residential development and greater mix of uses in proximity to transit stations in order to increase access to transit services; promote walkable, active environments; and support multimodal transportation. Recognizing the unique character of transit oriented areas throughout Wake Forest, subdistricts are established to adequately address topics such as historic preservation, residential transitions, and environmental conditions.

Table 2.5(C) TOD-O District Dimensional Standards										
	TOD Downtown	TOD Old Forestville	TOD Burlington Mills							
Yard Setbacks										
Front, Minimum (ft)	0	0	0							
Front, Maximum (ft)	0	10	10							
Street Side, Minimum (ft)	0	5	5							
Interior Side, Minimum (ft)	5 [1]	5 [1]	5 [1]							
Rear, Minimum (ft)	0	5	5							
Building Standards										
Height, Maximum (ft)	75 [2] [3]	45 [2]	75 [2]							
Height, Minimum (stories)	2	2	2							
Frontage Build Out, Minimum (%)	100	60	80							
Building Coverage, Maximum (%)	n/a	n/a	n/a							
Impervious Surface Coverage, Maximum (%)										
Notes										

- [1] Setback shall be 0 feet if fire rated partition wall provided.
- [2] Buildings greater than four stories in height shall be subject to the Height Transition standards established in Section ###.
- [3] All buildings adjacent to a property in the Historic White Street Subdistrict shall be subject to the Height Transition standards established in Section ###

### Chapter 2: Zoning Districts Activity Center Overlay (AC-O)

Purpose. The Activity Center Overlay District is established to accommodate unique focal points of the community where residents gather, socialize, live, work, and shop. Activity centers should include a wide variety of uses in a pedestrian-scaled environment that enhances quality of life, fosters creative placemaking, and provides living experiences unique to Wake Forest.

Table 2.5(D) AC-O District Dimensional Standards									
Yard Setbacks									
Front, Minimum (ft)	0								
Front, Maximum (ft)	10								
Street Side, Minimum (ft)	0								
Street Side, Maximum (ft)	10								
Interior Side, Minimum (ft)	5								
Rear, Minimum (ft)	10								
Building Standards									
Height, Maximum (ft)	60 [1]								
Height, Minimum (stories)	2								
Frontage Build Out, Minimum (%)	70								
Notes									
[1] Buildings greater than four stories in height shall be									

subject to the Height Transition standards established in

#### Chapter 2: Zoning Districts Questions for Discussion

- 1. Several zoning districts propose building heights taller than four stories. To transition heights, buildings taller than four stories are proposed to be "stepped back in height".
  - a. Is this appropriate?
  - b. All districts?
  - c. Are there other massing techniques to consider?





#### CHAPTER 3: USE REGULATIONS

#### **Chapter 3: Use Regulations Chapter Purpose and Structure**

#### Purpose

- Establish allowed principal, accessory, and temporary uses per zoning district
- Establish how uses are permitted per district (permitted, special use, etc.)
- Establish required supplemental standards

#### Structure

- 1. General Provisions
- 2. Classification of Uses
- 3. Principal Uses
- 4. Accessory Uses
- 5. Temporary Uses

#### Chapter 3: Use Regulations Classification of Uses

- General Use Types
- Qualified Uses
  - Floor dependent
  - Square footage dependent
  - Public or private designation
- Principal Uses
  - Allowance
  - Use Categories



#### Chapter 3: Use Regulations Use Tables

- Uses assigned per district based on primary and supporting uses identified as appropriate per future land use designation in Community Plan
- Goal of revisions to allow a greater variety of uses within districts but in a more context sensitive manner

#### **Neighborhood Commercial**

#### Description:

Neighborhood Commercial uses include local-serving commercial nodes that provide surrounding residents with convenient access to day-to-day goods and services. Examples include hair salons, cafes, dry cleaners, restaurants, and small grocery or convenience stores. Neighborhood Commercial uses should support compact, pedestrian-oriented, mixed use environments with building scales compatible with adjacent residential areas. In cases other than adaptive reuse, new Neighborhood Commercial uses should include vertical mixed use buildings with ground-floor commercial and upper-story residential or office. They should be located along the Town's major roadways or intersections to provide a transition in intensity to more intense commercial areas and residential neighborhoods. High levels of pedestrian and bicycle access to residential areas should be emphasized, with well-connected sidewalks, trails, and bicycle routes ensuring residents can easily access Neighborhood Commercial nodes without having to drive. Future transit service expansions should target Neighborhood Commercial centers.

#### **Primary Uses:**

- Commercial Retail and Service
- O Food and Drink
- Office
- o Mixed Use

#### **Supporting Uses:**

- O Institutional and Civic
- O Entertainment and Cultural
- O Public Gathering Space
- o Live-Work
- O Upper-Story Residential











Source: Gramor Developmer

COMMUNITY PLAN TOWN OF WAKE FOREST

Table 3.3: Principal Uses	K	ey: P =	Permi	tted Us	e; S = S	Special	Use;	C = Co	ndition	al Dist	trict U	se	
	SUPPLEMENTAL STANDARDS	GR	NCR	MUR	TSR	DC	NB	СВ	IND	CI	os	TOD-O	AC-O
	STANDARDS	RE:	SIDEN'	TIAL									
Dormitory										Р			
Dwelling-Cottage Home Court	###	Р		Р									
Dwelling-Duplex	###	Р	Р	Р									
Dwelling-Multifamily	###			Р	Р							Р	Р
Dwelling-Multifamily, above ground						_	_						
floor only						Р	Р						
Dwelling-Single Family Detached	###	Р	Р	Р									
Dwelling-Townhome	###	С		Р	Р							Р	Р
Dwelling-Triplex/Quadplex	###	Р		Р									
Dwelling-Two Over Two	###			Р	Р							Р	Р
Family Care Home	###	Р	Р	Р									
Live-Work Unit	###			Р	Р	Р						Р	Р
Manufactured Housing	###	Р	Р										
Single-Room Occupancy	###	Р											
Residential Care Facility	###			Р	Р			С					
	PUE	SLIC &	INSTI	TUTIO	NAL								
Cemetery	###										Р		
Child/Adult Day Care Center	###	Р	Р	Р	Р	Р	Р	Р		Р		Р	Р
Civic Meeting Facility, 15,000 sq ft or										_			
more										Р			
Civic Meeting Facility, less than		Р	Р	Р	Р					Р			
15,000 sq ft		'		'	'					'			
College/University										Р			
Community Support Facility	###					S	Р	Р		Р		С	
Correctional Institution													
Halfway Home	###						S						
Hospital								Р	Р				
Park		Р	Р	Р	Р	Р	Р	Р	Р	Р	Р	Р	Р
Place of Worship, 15,000 sq ft or										Р			
more										·			
Place of Worship, less than 15,000		Р	Р	Р	Р		С	С		Р			
sq ft													
Public Cultural/Community Facility,										Р			
15,000 sq ft or more  Public Cultural/Community Facility,													
less than 15,000 sq ft		Р	Р	Р	Р					Р			
Public Entertainment/Recreation		†											
Facility, 15,000 sq ft or more										Р			
Public Entertainment/Recreation		1_	_		_								
Facility, less than 15,000 sq ft		Р	Р	Р	Р					Р			
Public Service/Safety Facility						Р		Р	Р	Р		Р	Р
School, Elementary	###	Р		Р					С	Р			
School, High	###									Р			
School, Middle	###	1							С	Р			
School Vocational/Technical		1					Р	Р	Р		t	Р	
School Vocational/Technical, above		1				<u> </u>	<u> </u>	<u> </u>			<u> </u>		_
ground floor only						Р							Р

Table 3.3: Principal Uses	Key: P = Permitted Use; S = Special Use; C = Conditional District Use												
	SUPPLEMENTAL STANDARDS	GR	NCR	MUR	TSR	DC	NB	СВ	IND	CI	os	TOD-O	AC-O
	STANDANDS	COI	MMER	CIAL									
Adult Establishment	###								S				
Artisan Manufacturing	###			Р	Р	Р	Р	Р	Р			Р	Р
Bank, Credit Union, Financial	,,,,,						_	_					
Services	###					С	Р	Р				С	
Bar	###			Р	Р	Р	Р	Р				Р	Р
Bed and Breakfast Home	###	S		S	S	Р							
Co-Working						Р	Р	Р					
Co-Working, above ground floor only					Р							Р	Р
Crematorium									Р				
Food Truck, court	###					С	Р	Р				Р	Р
Funeral Home							Р	Р					
General Commercial, less than 100,000 sq ft	###			Р	Р	Р	Р	Р				Р	Р
General Commercial, 100,000 sq ft	###							С					С
or more	###												C
Heavy Commercial Sales								Р	Р				
Hotel	###					Р		Р				Р	Р
Internet Sweepstakes Facility													
Medical Clinic							Р	Р		Р		Р	Р
Medical Clinic, above ground floor only						Р							
Micro-Brewery/Winery/Distillery	###				Р	Р	Р	Р	Р			Р	Р
Personal Services				Р	Р	Р	Р	Р				Р	Р
Post Office							Р						
Private Cultural/Community Facility, 15,000 sq ft or more					С	С	Р	Р	Р			Р	Р
Private Cultural/Community Facility, less than 15,000 sq ft				Р	Р	Р	Р	Р	Р			Р	Р
Private Entertainment /Recreation Facility, 15,000 sq ft or more	###				С	С	Р	Р	Р			Р	Р
Private Entertainment /Recreation Facility, less than 15,000 sq ft				Р	Р	Р	Р	Р	Р			Р	Р
Private Meeting/Event Facility, 15,000 sq ft or more						С	С	Р	Р			Р	Р
Private Meeting/Event Facility, less than 15,000 sq ft				С	С	Р	Р	Р	Р			Р	Р
Private Studio - Art, dance, martial arts, music				С	С	С	Р	Р	Р			Р	Р
Private Studio - Art, dance, martial arts, music, above ground floor only				Р	Р	Р							
Professional Services		1	<del>                                     </del>	С	С	С	P	Р	P			P	P
Professional Services, above ground		1					+-	H	+ -			-	<del>  '</del>
floor only				Р	Р	Р							
Restaurant				Р	Р	Р	Р	Р				Р	Р
Restricted Commercial	###							Р					
Shooting Range, Indoor	###							Р	Р				
Shooting Range, Outdoor	###	1									S		
Short Term Rental	###	Р	Р	Р	Р	Р						Р	Р

Table 3.3: Principal Uses	K	ey: P =	Permit	tted Us	e; S = S	pecial	Use;	C = Co	ndition	al Dist	trict U	se	
	SUPPLEMENTAL STANDARDS	GR	NCR	MUR	TSR	DC	NB	СВ	IND	CI	os	TOD-O	AC-O
		STRIA	L & Al	UTOM	OTIVE								
Brewery/Winery/Distillery								Р	Р				
Car Wash	###							Р	Р				
Commercial Kitchen								Р	Р				
Concrete/Cement Manufacturing	###								S				
Industry, Heavy													
Industry, Light	###							Р	Р				
Landfill													
Liquid Natural Gas Processing	###								S				
Materials Recovery & Waste Transfer Facility	###								S				
Parking Lot	###	Р	Р			С							
Parking Structure	###					Р		Р				Р	Р
Recycling Collection Station	###								Р				
Storage, Self-Service	###							Р	Р				
Storage, Self-Service, above ground floor only	###						С						
Storage Warehouse, Indoor									Р				
Vehicle Fueling Station	###						Р	Р					
Vehicle Rental/Leasing/Sales	###							Р					
Vehicle Services - Major	шш								Р				
Repair/Body Work	###							S	Р				
Vehicle Services - Minor Maintenance/Repair	###						Р	Р	Р				
Wholesaling and Distribution									Р				
	UTILIT	IES &	INFRA	STRU	CTUR	Ε							
Transit Station												Р	
Utilities - Class 1		Р	Р	Р	Р	Р	Р	Р	Р	Р	Р	Р	Р
Utilities - Class 2		Р	Р	Р	Р	Р	Р	Р	Р	Р	Р	Р	Р
Utilities - Class 3									S				
Solar Farm													
Wireless Telecommunications Equipment	###	Р	Р	Р	Р	Р	Р	Р	Р	Р	Р	Р	Р
Wireless Telecommunications Tower	###	S	S	S	S	S	S	S	S	S		s	S
	AGRICUI	TURE	& AN	IMAL	RELAT	ED							
Animal Production													
Garden		Р	Р										
Indoor Agriculture									Р				
Nursery & Garden Center	###	Р					Р	Р					
Riding Stable	###	Р									Р		
Veterinary and Animal Care Services, indoor and outdoor	###							Р					
Veterinary and Animal Care Services, indoor only	###						Р	Р				Р	Р

Table 3.4: Accessory Uses		Key:	P = Pe	rmitted	l Use; S	= Spe	ecial U	se; C =	Cond	litional	Use		
	SUPPLEMENTAL STANDARDS	GR	NCR	MUR	TSR	DC	NB	СВ	IND	CI	os	TOD-O	AC-O
Accessory Dwelling Unit	###	Р	Р	Р									
Accessory Commercial Unit	###	Р	Р	Р	Р								
Accessory Retail/Restaurant	###		-		P	Р	Р	Р	Р			Р	Р
Accessory Structure	###	Р	Р	Р	P	P	P	P	P	Р	Р	P	P
Agritourism	"""	P		•	<u> </u>			<u> </u>		·			<u> </u>
ATM	###			P	P	Р	P	Р				Р	P
Backyard Small Animal Keeping	###	Р	Р	Р	· ·			i i			P		<u>'</u>
Cemetery	###	P	P	Р	Р					Р			
Child/Adult Day Care Home	###	P	P	Р	Р					<u> </u>		Р	<b> </b>
Cluster Mailbox Unit	###	P	P	P	P	Р	Р	Р	P	Р	Р	P	Р
Community/Recreation Center	###	P	P	P	P	P	P	P	P	P	P	P	P
Donation Drop Box	###	'	'	-	-	'	<u> </u>	P	'	P	P	'	<u>'</u>
•	###						S	P		Г	Г		
Drive-Thru/Drive-In Facility							3	-	-				
Drone Delivery Operations Facility	###	_	_	_			_	Р	P	_	_	_	
Electric Vehicle Charging Facility	###	Р	Р	Р	Р	Р	Р	Р	Р	Р	Р	Р	Р
Fleet Vehicle	###							Р	Р				
Storage/Maintenance Food Truck, Accessory	###					Р	P	Р	Р	Р	P	Р	P
	###	Р	Р	P	P	P	P	P	P	P	P	P	P
Garden, Accessory	44.44			<u> </u>	-		Р	Р	Р	Р	Р		
Home Occupation	###	Р	Р	Р	Р	Р						Р	Р
Outdoor Display / Sale of Merchandise, Accessory	###			Р	Р	Р	Р	Р	Р			Р	Р
	###			Р	Р	Р	Р	Р				Р	Р
Outdoor Seating, Accessory	###			Г	Г	Г	Г	Г	P			Г	
Outdoor Storage Yard	иши	Р	В	P	Р	Р	Р	Р	Р			Р	P
Produce Stand	###	P	P P	P	P	P	P	P	Р	P	P	P	
Public Art		Р	Р	Р	Р	Р	Р	Р	Р	Р	Р	Р	Р
Solar Energy Collection System, Canopy	###			Р	Р	Р	Р	Р	Р	Р	Р	Р	Р
Solar Energy Collection System,		_	_		_				_			_	_
Ground Mounted	###	Р	Р	Р	Р	Р	Р	Р	Р	Р	Р	Р	Р
Solar Energy Collection System, Roof Mounted	###	Р	Р	Р	Р	Р	Р	Р	Р	Р	Р	Р	Р
Table 3.5: Temporary Uses		Kev:	P = Pe	rmitted	Use: S	= Spe	ecial U	se: C =	Cond	litional	Use	<u>.                                      </u>	
	SUPPLEMENTAL STANDARDS	GR	NCR	MUR	TSR	DC	NB	СВ	IND	CI	os	TOD-O	AC-O
Contractor Trailer / Temporary Real Estate Sales	###	Р	Р	Р	Р	Р	Р	Р	Р	Р	Р	Р	Р
Emergency Declaration Related		Р	Р	Р	Р	Р	Р	Р	Р	Р	Р	Р	Р
Farmers Market	###	Р	Р	Р	Р	Р	Р	Р	Р	Р	Р	Р	Р
Food Truck, temporary	###	Р	Р	Р	Р	Р	Р	Р	Р	Р	Р	Р	Р
Garage / Estate Sale	###	Р	Р	Р	Р	Р	Р					Р	Р
Mobile Classroom	###	Р		Р					Р	Р			
Mobile Retail/Services	###	Р	Р	Р	Р	Р	Р	Р	Р		Р	Р	Р
Outdoor Display / Sale of	###			Р	Р	Р	Р	Р	Р			Р	Р
Merchandise, temporary					•		<u> </u>						
Outdoor Storage, temporary	###				Р			Р	Р			Р	Р
Portable Outdoor Storage Device	###	Р	Р	Р	Р		Р	Р	Р	Р		Р	Р
Pop-up Retail/Restaurant				Р	Р	Р	Р	Р	Р			Р	Р
Seasonal Sales	###						Р	Р					
Special Event	###	Р	Р	Р	Р	Р	Р	Р	Р	Р	Р	Р	Р

#### **Supplemental Standards**

- Standards that apply to specific uses to ensure they are appropriate within the district(s) they are allowed
  - Design standards
  - Use restrictions (i.e. hours of operation)
  - Location restrictions (i.e. separation requirements; road type frontage)
  - Buffering
  - Stacking and circulation



Table 3.3: Principal Uses		Key: P	= Perm	itted U	se; S =	Specia	l Use; C	= Con	ditiona	l Distri	ct Use		
	SUPPLEMENTAL STANDARDS	GR	NCR	RMX	TSR	DC	NB	СВ	IND	CI	os	TOD-O	AC-O

#### Chapter 3: Use Regulations Questions for Discussion

- 1. Many square footage dependent uses have a 15,000 square foot threshold, particularly for non-residential uses in primarily residential districts. Is this threshold appropriate?
- 2. What other uses should have supplemental use standards?





#### NEXT STEPS

#### **Next Steps**

- Preliminary Zoning Districts and Uses Open House
  - Thursday, May 25
  - 11am to 1pm and 6:30pm to 8:30pm
  - Renaissance Centre





#### THANK YOU!